# Crowdsourcing Disaster Response

Pixels + Perception = Information



## Recent FirstLook Activations



- Natural Disasters (Earthquakes, Fires)
- Manmade Crises (Large accidents, Terrorism)
- Human Interest (World Cup, Olympics)

- 2013: 170 events
- 2014: 250 events
- 2015 Year to Date: 38









# Case Study: Nepal Earthquake April 2015







= SECTIONS



T VIDEO

Los Angeles **Orange County** 

Inland Empire Ventura County

#### WEATHER ALERT High Surf Advisory

#### **NEWS**

## 7.5-MAGNITUDE EARTHQUAKE **ROCKS NEPAL; DAMAGE** REPORTED



A 7.5-magnitude earthquake struck near Kathmandu, the capital of Nepal, on Friday, April 24,









Friday April 24 2015

### **NEWS**



Garland Response to Attack: 'Our Community Is Not Scared' Updated 1 min ago



Rescue helicopter interrupts Malibu beach wedding Updated 15 mins ago



Updated 16 mins ago

Killed on Vacation: Son Detained in Stabbing Death of Parents in Virgin Islands



Family of Motorist in Deadly Metro-North Crash Plans to Sue Updated 36 mins ago



Body found in North Hills apartment closet; roommate arrested Updated 42 mins ago

MORE NEWS >

## **TOP STORIES**





South El Monte man killed by deputies after stabbing his neighbors Updated 1 hr 11 mins ago

#### RECOMMENDED



Famed Dog Dies at 20











Delivered via: WMS

WMTS

**AWS** 

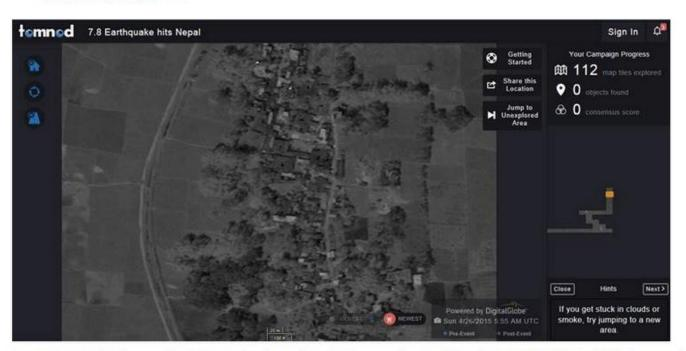
# DigitalGlobe opens access to satellite data to support disaster response efforts in Nepal

26 APR 2015

& by DigitalGlobe

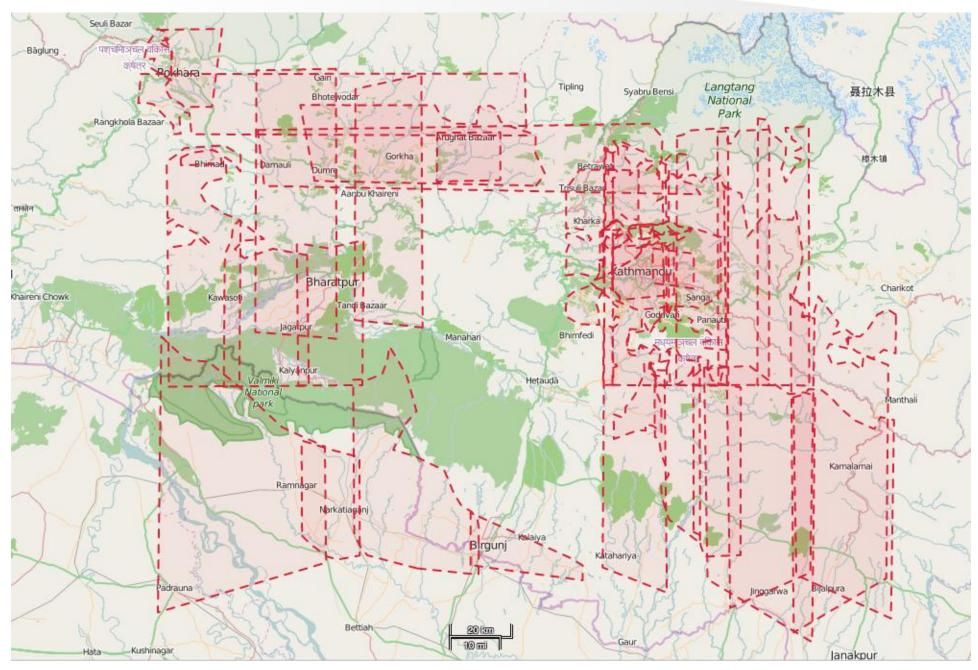
Crowdsourcing campaign underway to catalog earthquake's destruction

Share: f 💟 in 🚳 🖾 @ 🔀 136



In response to the devastating 7.8-magnitude earthquake that struck central Nepal on April 25, DigitalGlobe has made high resolution satellite imagery of the affected areas freely available online to all groups involved in the response and recovery effort. This imagery can be accessed via http://services.digitalglobe.com



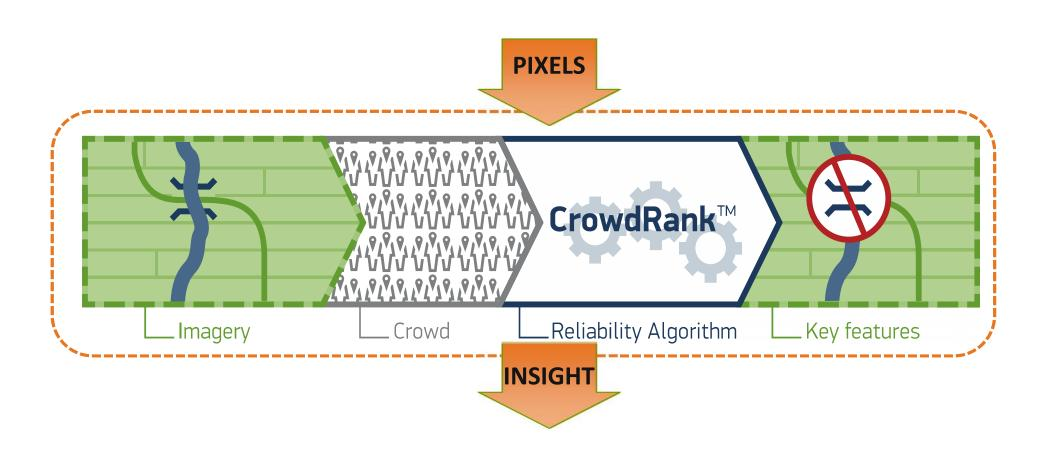


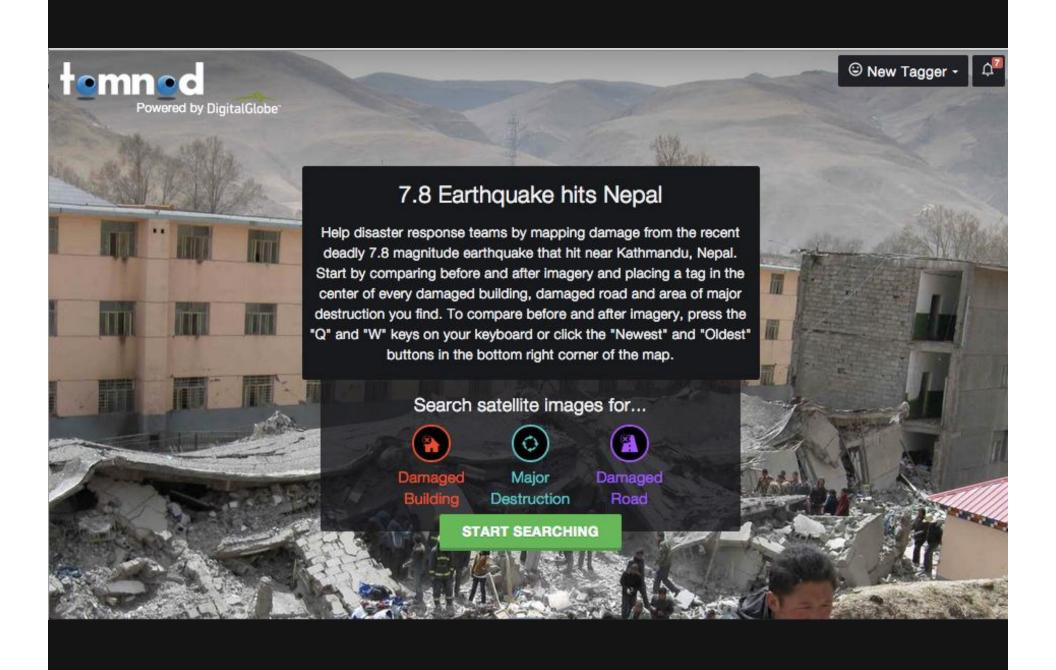


# How do we quickly analyze all of these images?

3810	nepal_earthquake_2015_29	sip	jpg	04/26/2015	103001004155C100	85.685782603349	27.510905952865	WV02
3809	nepal_earthquake_2015_28	sp	jpg	04/26/2015	1030010041B35A00	85.884548534315	27.496920751819	WV02
3807	nepal_earthquake_2015_26	sip	jpg	04/26/2015	104001000B91B600	85.296047282195	27.47415822515	WV03_VNIR
3791	nrsc_nepal_153123921	gdal	jpg		<unknown></unknown>	85.4066916667	27.7866138889	<unknown></unknown>
3790	nrsc_nepal_153123941	gdal	]pg		<unknown></unknown>	85.2553888889	27.6971083333	<unknown></unknown>
3789	nrsc_nepal_153123911	gdal	jpg		<unknown></unknown>	85.2559083333	27.7678138889	<unknown></unknown>
3788	nrsc_nepal_153123931	gdal	jog		<unknown></unknown>	85.33105	27.7765694444	<unknown></unknown>
3787	nepal_earthquake_2015_22	sip	jpg	04/26/2015	103001004074E700	84.241704221769	27.752545353403	WV02
3786	nepal_earthquake_2015_21	sip	jpg	04/26/2015	1030010041893300	84.078612777307	28.318702525916	WV02
3784	nepal_earthquake_2015_20	sip	ipg	04/26/2015	1030010041243E00	84.424690887283	27.719662572698	WV02
3783	nepal_earthquake_2015_19	sp	jpg	04/26/2015	10300100403C3100	84.063427680015	27,720681650379	WV02
3782	nrsc_nepal_153123961	gdal	jpg		<unknown></unknown>	85.4065805556	27.7142111111	<unknown></unknown>
3781	nepal_earthquake_2015_18	sip	jpg	04/26/2015	104001000B539D00	85.47423256595	27.723673395637	WV03_VNIR
3780	nepal_earthquake_2015_17	sip	jpg	04/26/2015	104001000ACACA00	85.314193496941	27.733811941676	WV03_VNIR
3779	nepal_earthquake_2015_16	sip	jpg	04/26/2015	104001000B91B600	85.294318399661	27.738479918758	WV03VNIR
3778	nepal_earthquake_2015_15	sip	jpg	04/24/2015	1050410012953D00	85.059160015642	30.616847627877	GE01
3777	nepal_earthquake_2015_14	sip	jpg	04/24/2015	1050410012953E00	85.279981845526	27.689204150356	GE01
3776	nepal_earthquake_2015_13	sip	jpg	04/24/2015	1050410012953F00	81.082407131717	26.87683471368	GE01
3775	nepal_earthquake_2015_12	s/p	jpg	04/25/2015	104001000A8B9E00	84.426145382897	27.500689972274	WV03_VNIR
3774	nepal_earthquake_2015_11	sip	jpg	04/25/2015	104001000AB66100	85.304393941829	27.500750236723	WV03_VNIR
3773	nepal_earthquake_2015_10	sip	jpg	04/25/2015	104001000B553200	85.417716079665	27.495833874191	WV03_VNIR
3772	nepal_earthquake_2015_09	sip	jpg	04/25/2015	104001000A851A00	85.531567766989	27.495699728154	WV03_VNIR
3771	nepal_earthquake_2015_08	sp	jpg	04/25/2015	105041001296A400	85.334193340819	27.670095977887	GE01
3770	nepal_earthquake_2015_07	sip	jpg	04/25/2015	102001003C9F6700	84.172225482956	27.450298220921	WV01
3769	nepal_earthquake_2015_06	sp	jpg	04/25/2015	102001003E82B500	86.507893423177	27.372990076232	WV01
3768	nepal_earthquake_2015_05	sip	pg	04/25/2015	102001003E8BBD00	84.671560315353	27.517678551348	WV01
3767	nepal_earthquake_2015_04	sip	jpg	04/25/2015	102001003CA96D00	84.9764476	27.5306412	WV01
3766	nepal_earthquake_2015_03	sip	jpg	04/25/2015	1020010039832F00	87.186100521818	26.647435194447	WV01
3765	nepal_earthquake_2015_02	sp	jpg	04/25/2015	102001003AB04100	85.878765	27.5382288	WV01
3764	nepal_earthquake_2015_01	sip	jog	04/25/2015	102001003D407500	85.648999035368	27.520039844738	WV01

## **Tomnod Crowdsourcing**





## Tomnod calls 1M+ people to action via email...



A 7.8 magnitude earthquake struck near Kathmandu, Nepal at noon on Saturday, killing thousands. Aftershocks and avalanches have caused fatalities and damage as far away as the basecamp of Mount Everest.

Help map the destruction by tagging damaged buildings, blocked roads and areas of major destruction!

This campaign offers pre-event imagery for context. Toggle between pre-event and post-event imagery by clicking the buttons on the bottom right corner of the campaign page, or by pressing the "Q" and "W" keys on your keyboard.

HELP MAP EARTHQUAKE DAMAGE IN NEPAL

ABOUT TOMNOD

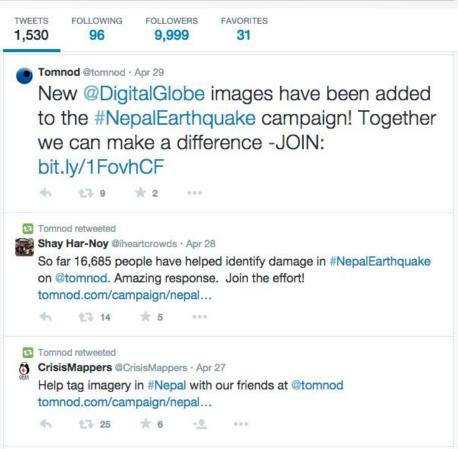
CONTACT US

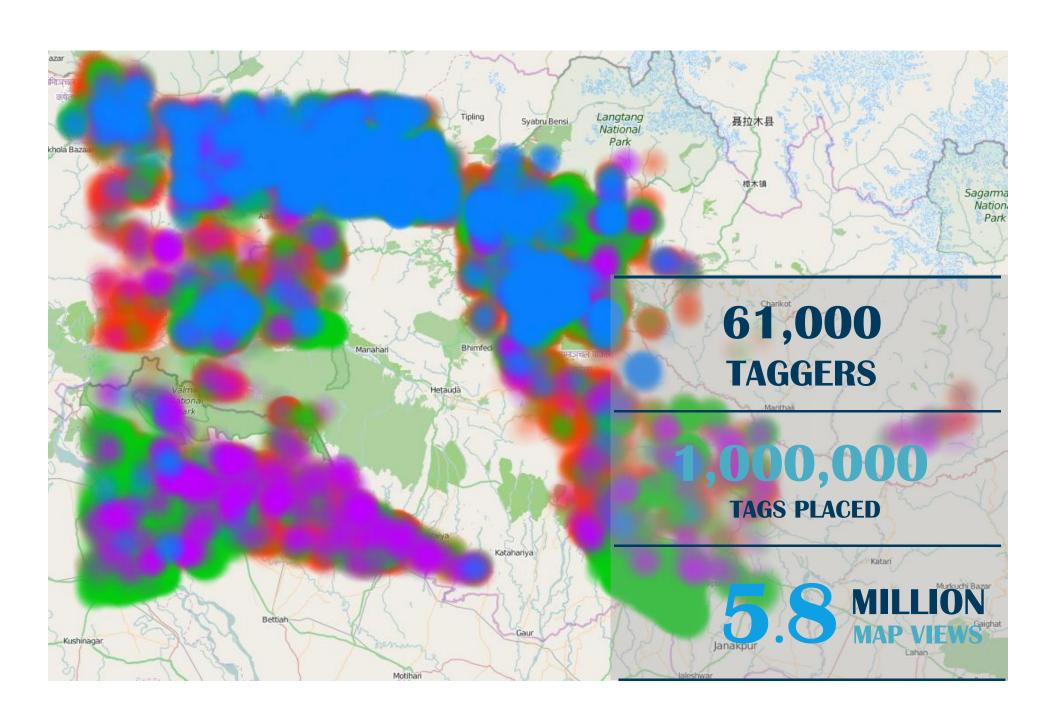
SOCIAL MEDIA



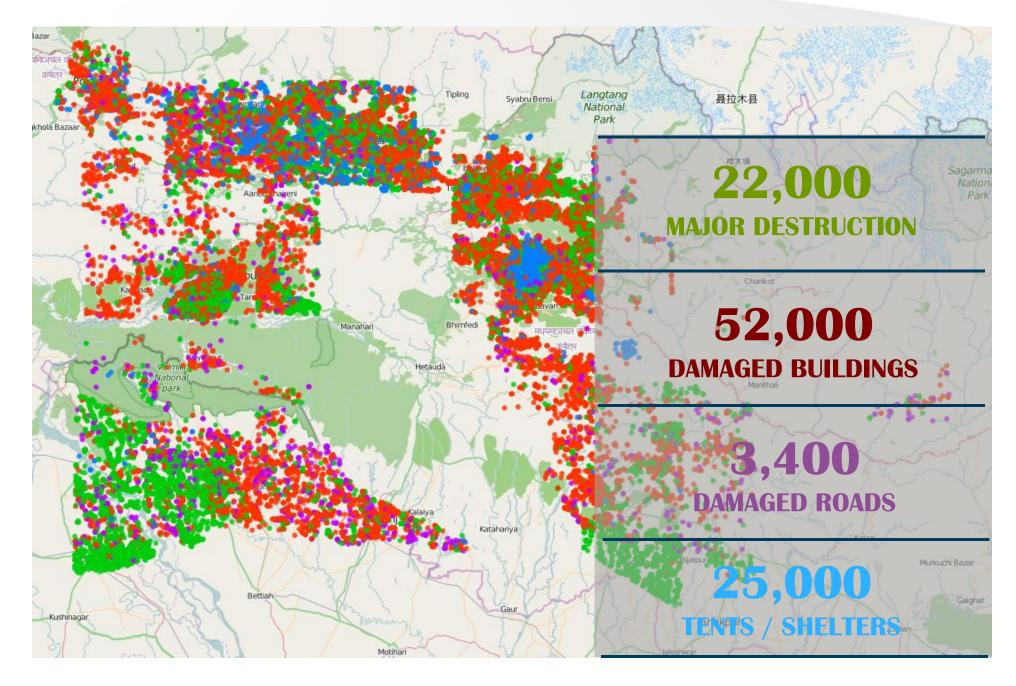
# ...and 75K+ people via social media (Facebook, Twitter, Youtube)













Tent / Shelter (1766)

Major Destruction (4313)

Damaged Building (4122)

Damaged Road / Bridge (106)

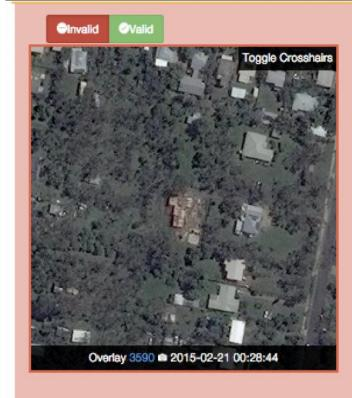
Sort by:

CrowdRank▼

Agreement

Map ID

Overlay ID





Overlay 3116 @ 2014-01-01 00:00:00

Map ID 46832 Lat/Lon -23.121913°, 150.733555°

## **DAMAGED ROADS**



# DAMAGED ROADS












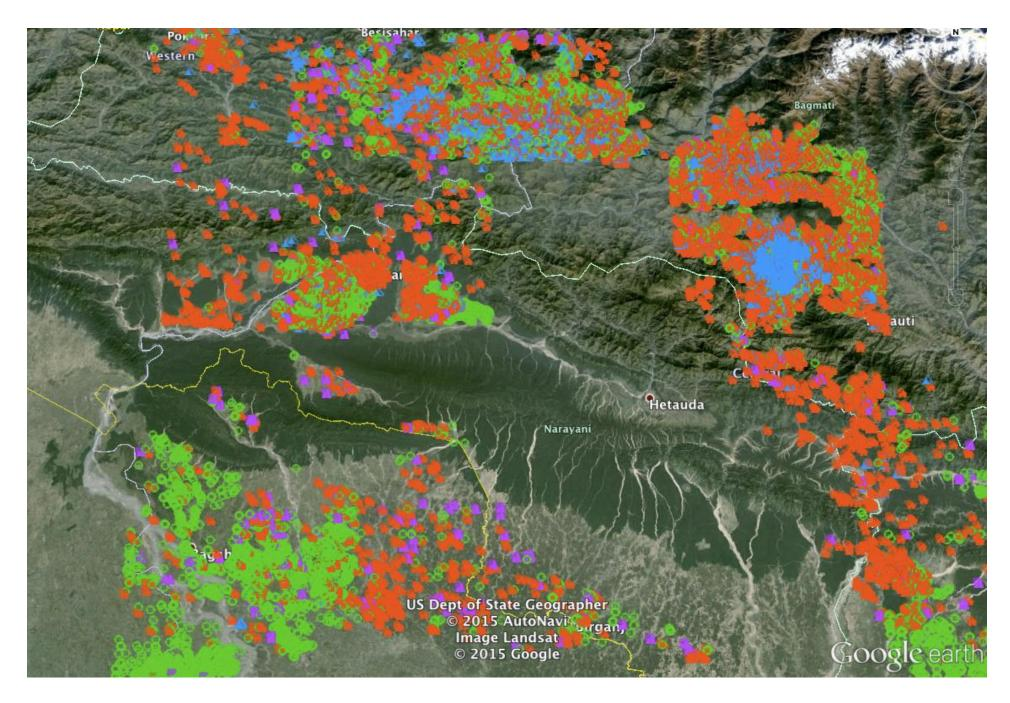




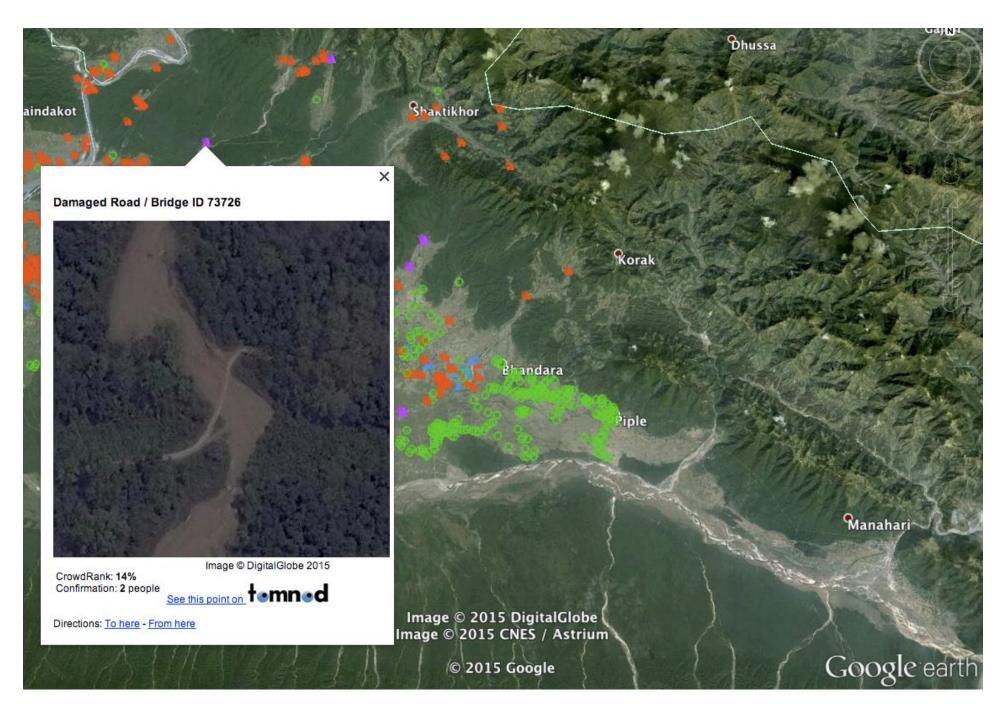








Easy dataset distribution via KMZ, SHP, WFS, GeoJSON, API, ...



Rapid, light-weight delivery to the field



# Learn More about temned

Download results: <u>blog.tomnod.com</u>

Join the crowd: <u>www.tomnod.com</u>

Get in touch: <a href="mailto:info@tomnod.com">info@tomnod.com</a>

facebook.com/tomnod

@tomnod