





Building a Centre of Excellence for EO-based monitoring of Natural Disasters

Funded under FP7-REGPOT-2012-2013-1
Activity: 4.1 Unlocking and developing the research potential of research entities established in the EU's Convergence regions and Outermost regions



Dr Haris KONTOES
Research Director of IAASARS/NOA
Project Coordinator

SWF/GEO Workshop on Natural Disasters Mitigation and Earth Observations 13/01/2014, Geneva, Switzerland



FP7-Regpot-2012-23-1

BEYOND Concept



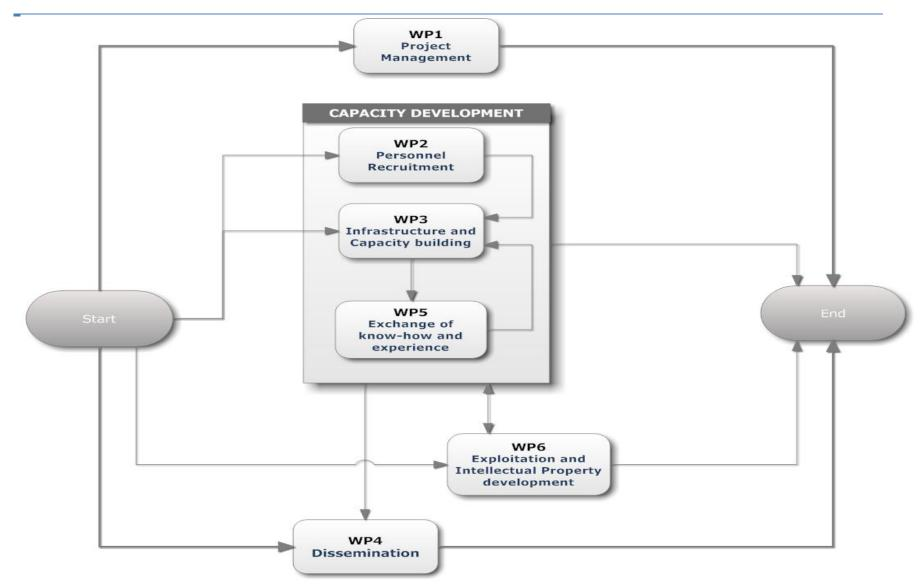
BEYOND aims to maintain and expand the existing state-of-the-art and interdisciplinary research potential, by

<u>Building</u> a Centre of <u>Excellence</u> for Earth <u>Observation</u> based monitoring of <u>Natural</u> <u>Disasters</u>

in south-eastern Europe, with a prospect to increase its access range to the wider Mediterranean region through the integrated cooperation with more than 20 **twining organizations at Europe and US**

BEYOND WP structure





BEYOND Financial Aspects



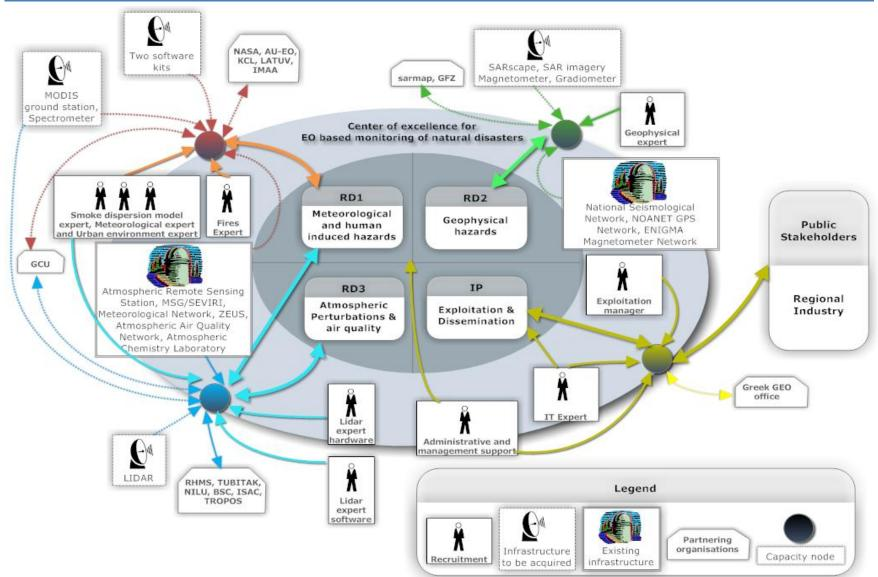
FP7 REGPOT 2012-2013 funding – Period 2013-2016

TOTAL	ALL WPs		P.M.	Person-nel	Travel	Other direct costs	Sub- contract	Indirect	Total
			469	1207980	245864	599100	109000	143706.08	2305650
Total costs WP1	MANAGEMENT		24	73181	12000	0	6000	5962.67	97143.67
Total costs WP2	PERSONNEL RECRUITMENT		356	863438	0	3100	0	60657.66	927195.66
Total costs WP3	INFRASTRUCTURE AND CAPACITY BUILDING		49	149401	0	596000	70000	52178,07	867579,07
Total costs WP4	DISSEMINATION		21	64029	114196	0	23000	12475,75	213700,75
Total costs WP5	EXCHANGE OF KNOW-HOW AND EXPERIENCE		10	30490	119668	0	0	10511.06	160669.06
Total costs WP6	EXPLOITATION AND INTELLECTUAL PROPERTY DEVELOPMENT		9	27441	0	0	10000	1920,87	39361,8721

2.3 MEuros EC Contribution Additional funding from Structural Funds ~270KEuros

BEYOND How to achieve goals?

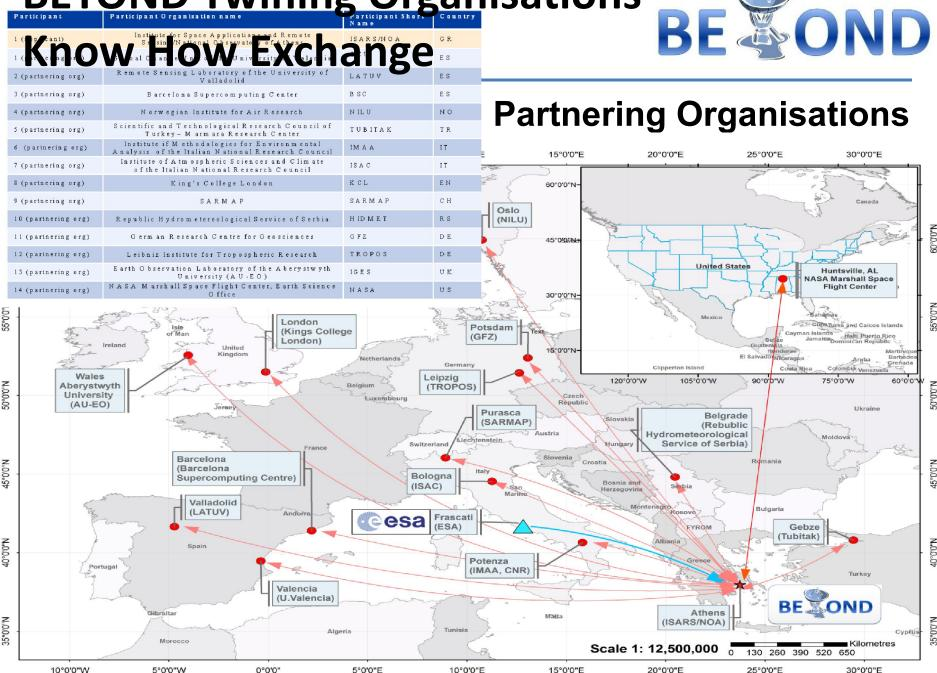




BEYOND Twining Organisations-BE OND Know How Exchange

- ➤ Enhancing research capacity via training and integration of new technologies and know-how, by establishing sustainable strategic partnerships with high profile research entities
 - > DLR EO Center of the German Aerospace Center
 - > ESA European Space Agency (Directorate of Earth Observation Programmes)
 - > GCU-Global Change Unit of the University of Valencia
 - >LATUV-Remote Sensing Laboratory of the Un. Of Valadolid
 - > BSC Barcelona Supercomputing Center
 - > NILU Norwegian Institute for Air Research
 - > TUBITAK Scientific and Technological Research Council of Turkey
 - > IMAA Inst of Methodologies for Environmental Analysis of INRC
 - > ISAC Inst of Atmospheric Sciences and Climate of INRC
 - > KCL King's College London
 - > SARMAP
 - > HIDMET Republic Hydrometeorological Service of Servia
 - > GFZ German Research for Geosciences
 - > TROPOS Leibniz Inst for Tropospheric Research
 - > AU-EO EO Laboratory of the Aberystwyth University
 - > NASA NASA Marshall Space Flight Center, Earth Science Office
 - Chapman University USA

BEYOND Twining Organisations-



BEYOND Observation & Monitoring Infrastructures



Through BEYOND it will be possible to:

- ➤ Set up innovative integrated observational solutions that will allow to a multitude of monitoring networks (space borne and ground-based) to operate at the premises of the National Observatory of Athens, in a complementary, unified and coordinated manner with similar existing capacities/infrastructures at Europe and US. The monitoring infrastructure includes:
 - > X-/L- band acquisition station (MODIS-EOS Aqua and Terra, NPP, JPSS, NOAA, Met Op, FengYun) (South Easter Europe, Balkans, Middle East, Continental Coverage) to be part of the DB network
 - > MSG SEVIRI Acquisition station (Continental Coverage)
 - ➤ Mirror Site of ESA's Sentinel missions (Copernicus) for full and near real time image acquisition of S-1, S-2, and future S3, S5P missions (South Easter Europe, Balkans, Middle East, Continental Coverage)
 - ➤ Active remote sensing system, namely **PollyXT portable Raman lidar system**, enhancing the existing in-situ Air quality monitoring capabilities used in field studies of aerosols (Regional Coverage)
 - ➤ Magnetometer stations part of the ENIGMA-NOA network (National Coverage)
 - ➤ Nationwide **Seismological network** (National Coverage)
 - ➤ Nationwide **GPS/GNSS network** (National Coverage)
 - Nationwide Meteo network (National Coverage)

apacity nfrastructu

BEYOND/NOA Observation & Monitoring Networks





Atmospheric Remote Sensing Station in Athens since 2008 (member of the NASA – AERONET network)



Operation of the mobile lidar of ESA by IAASARS



Development of a sophisticated advanced lidar system in the frame of BEYOND

frastructure Capacity

capaci nfrastructure Buildi

BEYOND Data Acquisition, Archiving and Delivery



- > Create archives and databases of long series of space based and in-situ observations and derived higher level products
 - ➤ Design and operate the HW/SW infrastructure (servers) to host the processing of the data from the deployed ground segment (X-/L-band, MSG/SEVIRI, ESA's Mirror Site Sentinel), and meet the requirements of the DB network to integrate the hosted acquisition stations
 - ➤ Design and operate cloud computing archiving/ processing/ retrieval facilities to host the satellite image files and data catalogues of the ground segment (GEANT cloud computing services)
- ➤ Make the observations and products available for exploitation with the involvement of stakeholders, scientists and/or institutional users, applicable for down-streaming to their specific needs
- ➤ Establishing continuous contacts, and sign new MOUs with End Users, Scientists, and International Organisations e.g., DEH SA, Hellenic Min. of Environment, Fire Brigades, Civil Protection Authorities, InterBalkan Center, ESA, GEO-Natural Disaster Task, GEO-Urban Env Task, DLR, ACTRIS, EARLINET, EFMC

BEYOND Outreach and Visibility



- Expanding visibility to the national, regional and European communities, and expand the know-how, through:
 - ➤ Participation and contributions to international conferences related to BEYOND subjects
 - > Organisation BEYOND related dedicated conferences
 - ➤ Making media publications in widely circulated national and international journals
 - > Issuing the BEYOND newsletter
 - > Setting up and maintaining the BEYOND Web Site
- ➤ Designing a robust Intellectual Property development plan for management and protection of the built capacity and project output



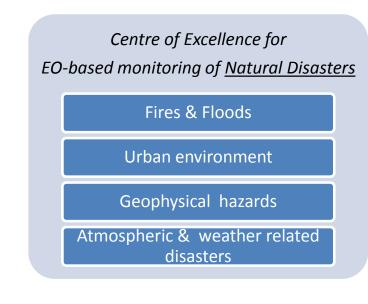
\mathbf{m} City D

BEYOND Service/Product Archiving and Delivery



- ➤ Cover research/product/service generation requirements for a broad portfolio of natural disaster phenomena as
- ➤ Earthquakes
- Volcanoes
- Landslides
- Wildfire monitoring and mapping
- Smoke and toxic gasses dispersion
- > Dust storms
- > Air quality
- > Floods
- ➤ Urban Heat islands

(three research domains of BEYOND, RD1: Meteorological and human induced hazards, RD2: Geophysical hazards, and RD3: Atmospheric pollution and air quality)





Regional Real Time Fire Monitoring - NOA's MSG SEVIRI Station




SEVIRI MIR 070823_1030 UTC

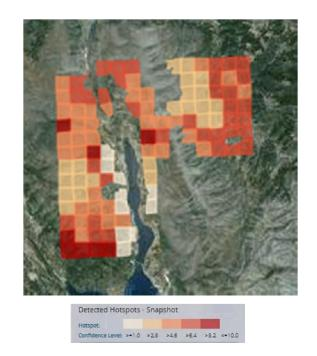
POTENTIAL FIRE CONFIRMED FIRE

On-line Fire Services dissemination Through NOA's dedicated web interface



(http://ocean.space.noa.gr/seviri/fend_new/index.php)





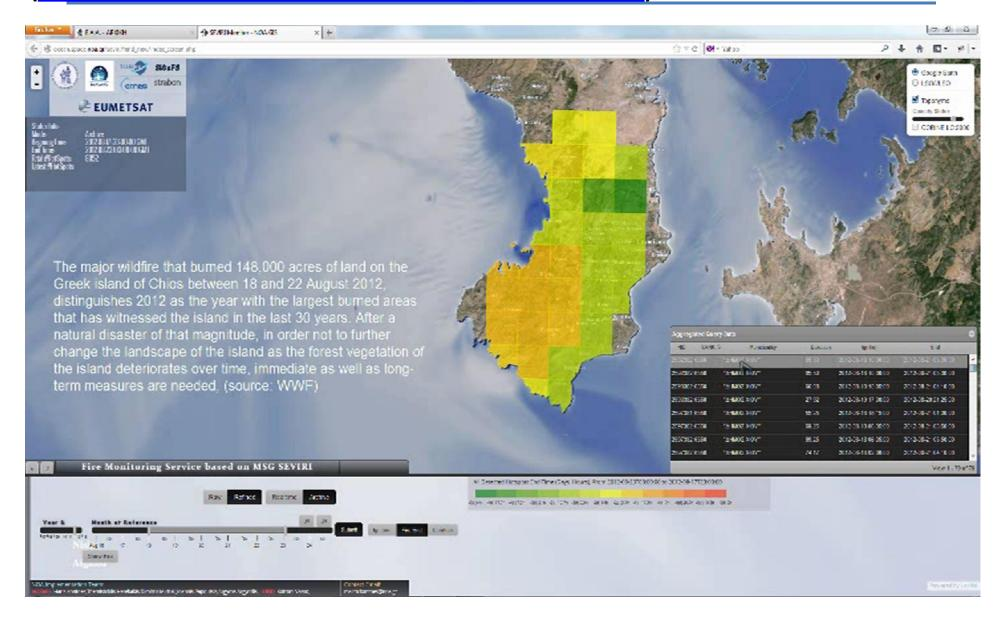
Raw resolution: 3.5x3.5 km wide pixel over entire

Refined resolution: 0.5x0.5 km wide pixel over entire Greece

On-line Fire Services dissemination Through NOA's dedicated web interface



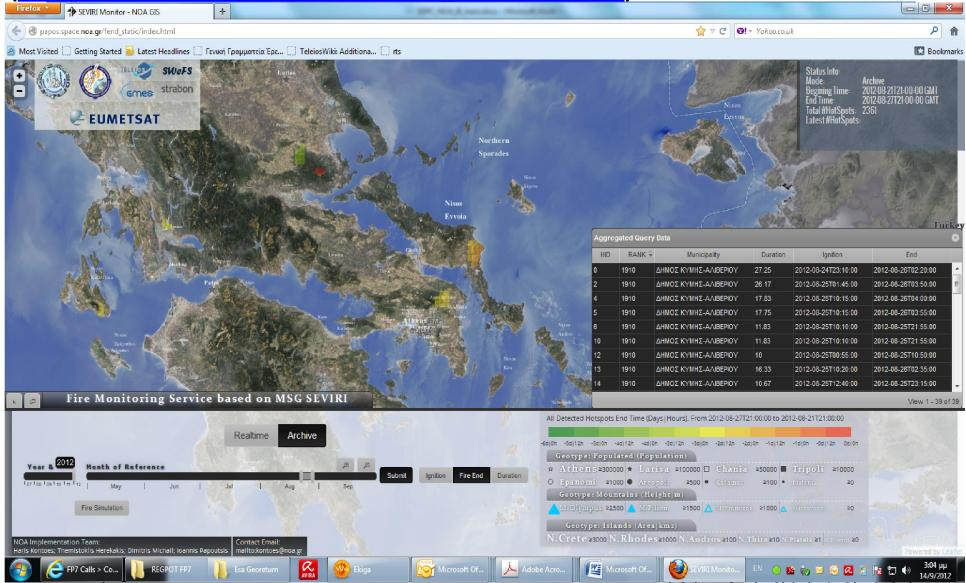
(http://ocean.space.noa.gr/seviri/fend_new/index.php)



On-line Fire Services dissemination Through NOA's dedicated web interface

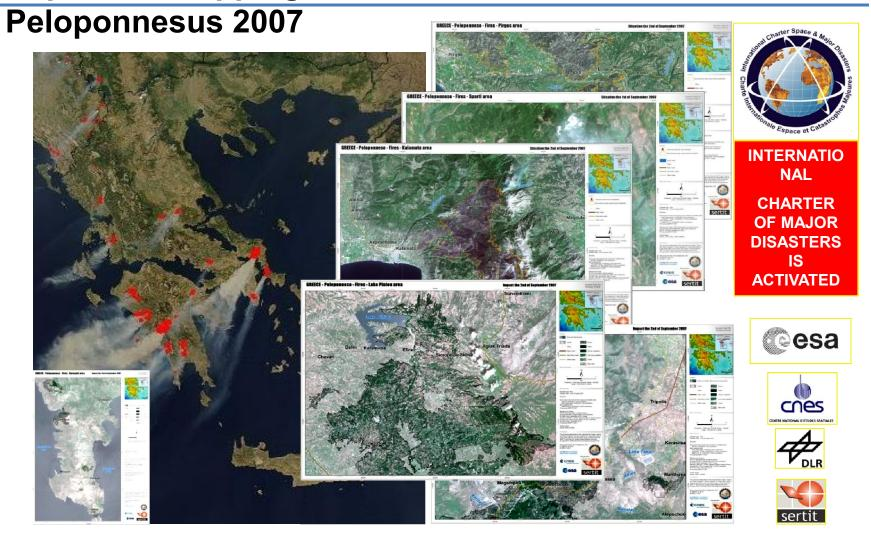


(http://ocean.space.noa.gr/seviri/fend_new/index.php)



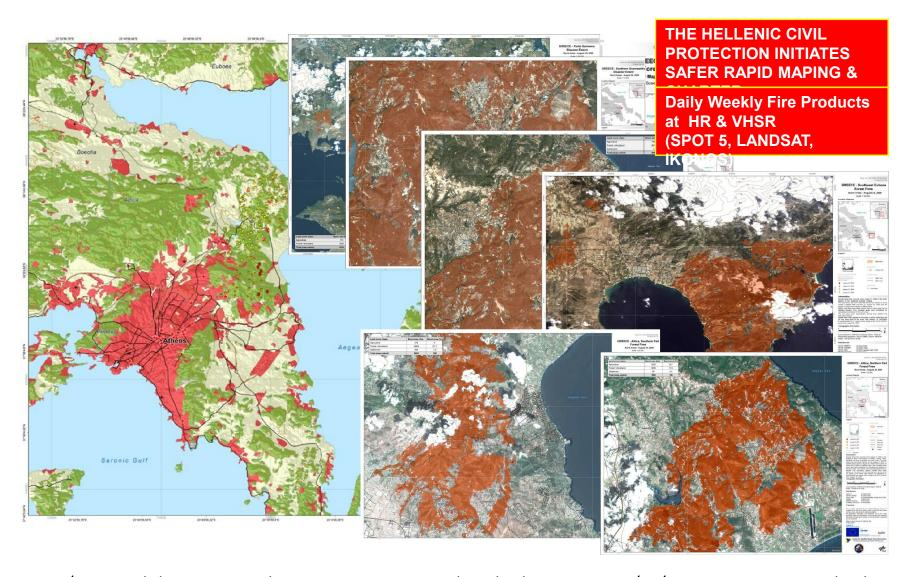


Rapid Fire Mapping Activation in Greece –



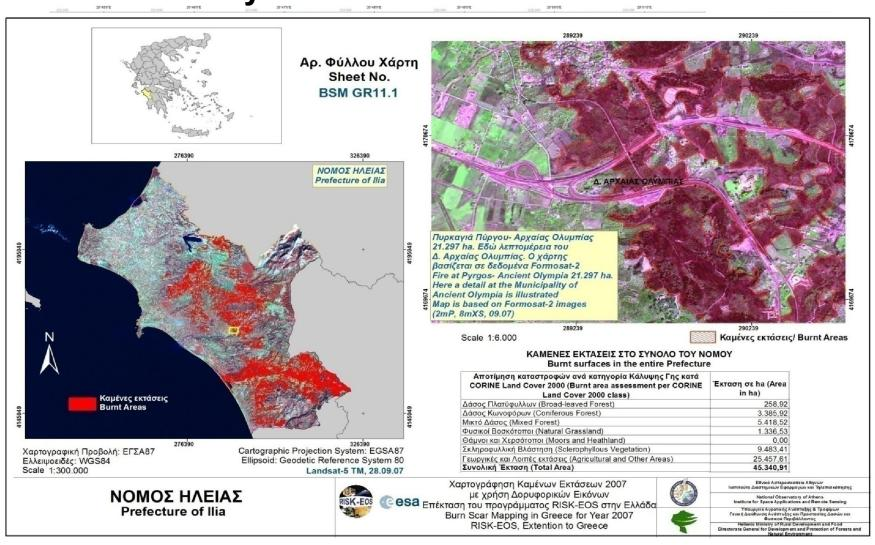


Rapid Fire Mapping Activation in Greece – Athens 2009



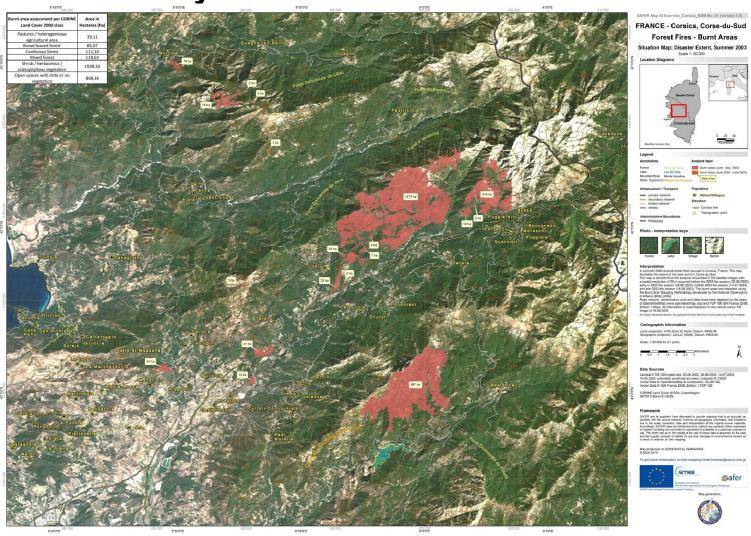


Burnt Area Mapping - Emergency Support Immediate Recovery Actions





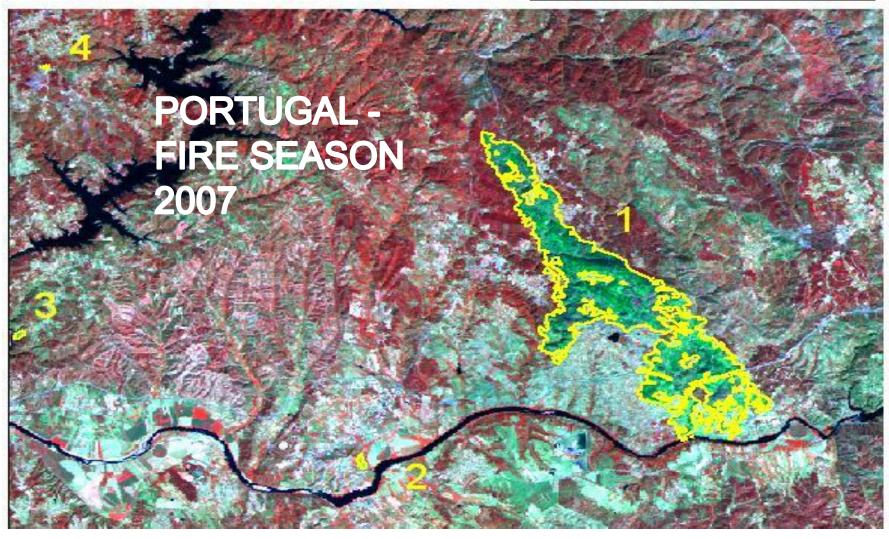
Burnt Area Mapping - Emergency Support Immediate Recovery Actions



SWF/GEO Workshop on Natural Disasters Mitigation and Earth Observations 13/01/2014, Geneva, Switzerland



BE Seasonal Burn Scar Mapping & Damage Assessments – **Recovery Phase**

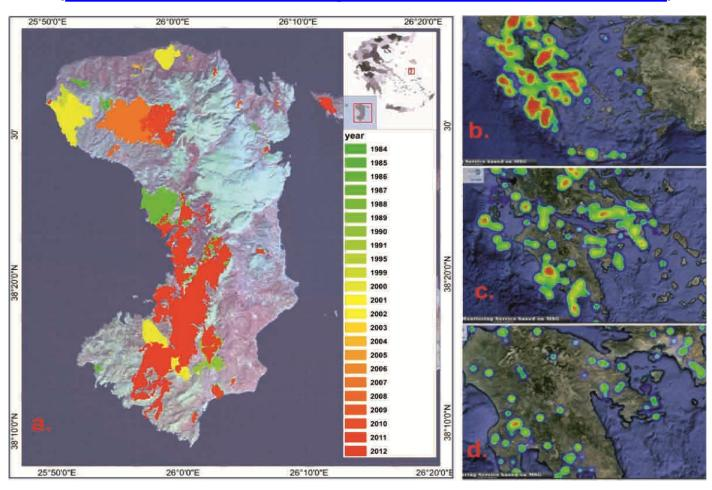


SWF/GEO Workshop on Natural Disasters Mitigation and Earth Observations 13/01/2014, Geneva, Switzerland



BE OND Diachronic Burn Scar Mapping & Damage Assessments at HR

On-line dissemination through NOA's dedicated web interface (http://ocean.space.noa.gr/diachronic_bsm/index.php)



Diachronic Burn Scar Mapping

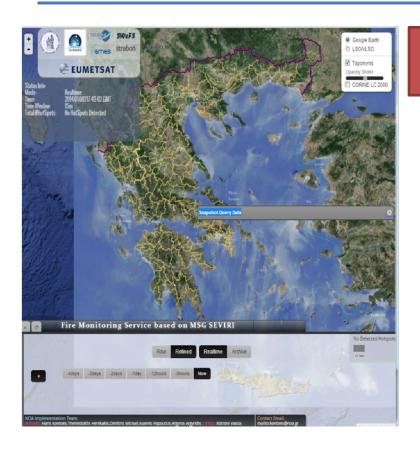
On-line dissemination through NOA's web interface (http://ocean.space.noa.gr/diachronic_bsm/index.php)







Forecasting of wild fire smoke dispersion



Fire monitoring service based on MSG SEVIRI (satellite fire detection every 5 minutes)



WRF modeling system (meteorological forecasting)



FLEXPART
Lagrangian Dispersion model



Gas and particle concentrations

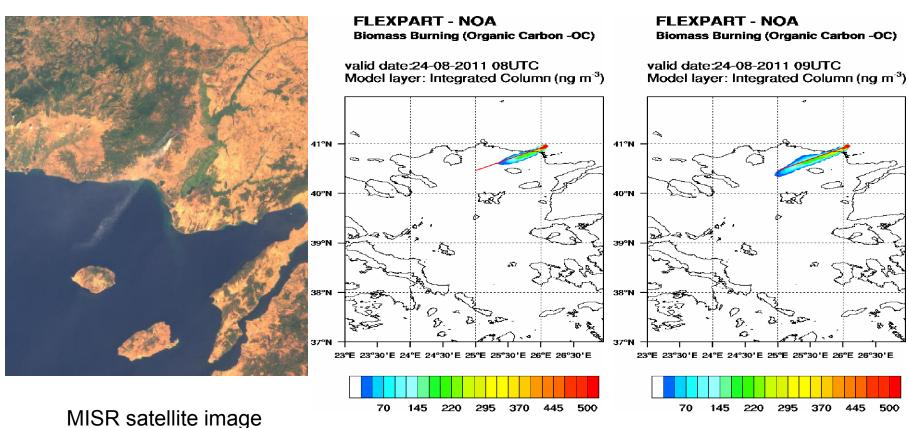


Deposition fluxes

Smoke plume trajectories



Forecasting of wild fire smoke dispersion

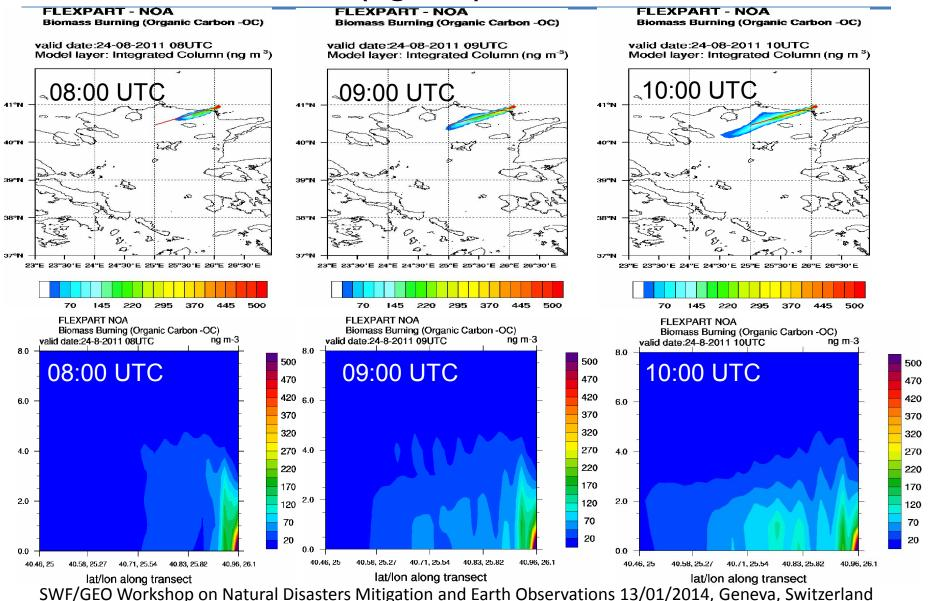


MISR satellite image 24 August 2011, 08:00 UTC

Simulated concentration of Organic Carbon (ng m⁻³) 24 August 2011, 08:00 (left) and 09:00 (right) UTC

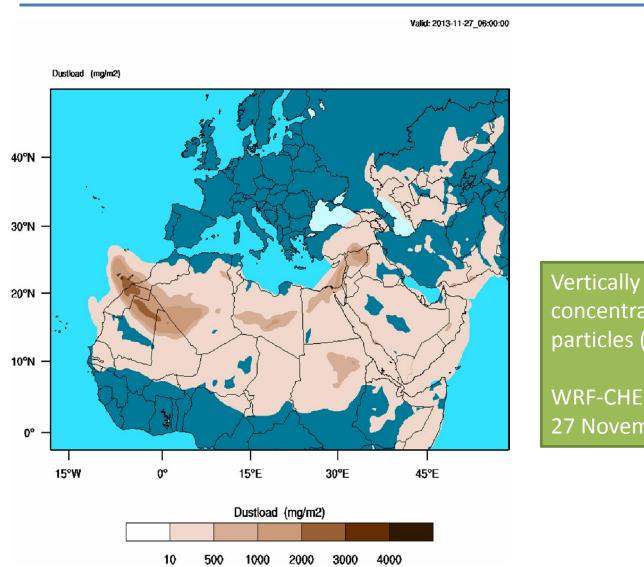
Forecasting Vertical structure of smoke plume Cross section of Organic Carbon concentration (ng m-3)





Forecasting of mineral dust transport in the atmosphere





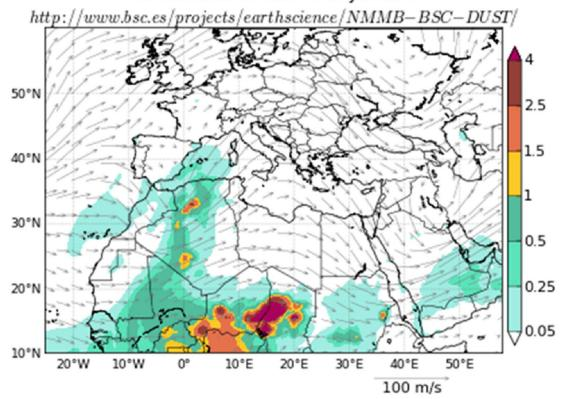
Vertically integrated concentration of airborne dust particles (mg/m²)

WRF-CHEM simulation, 27 November 2013, 06:00 UTC

Forecasting of mineral dust transport in the atmosphere



NMMB/BSC-Dust Dust Load (g/m^2) and 700 hPa Wind 72h forecast for 12UTC 11 Jan 2014




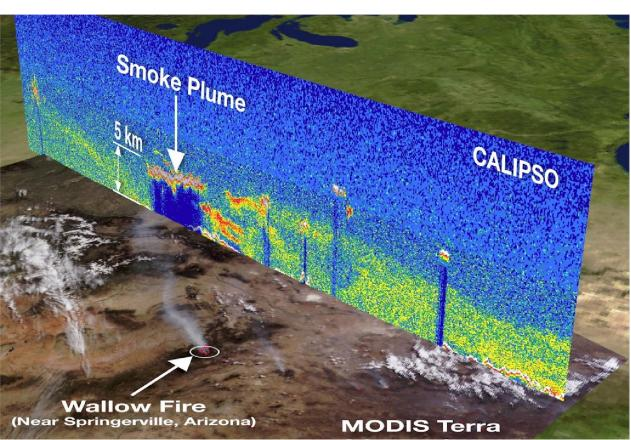
Vertically integrated concentration of airborne dust particles (g/m²) and wind vectors at 700 hPa

NMMB-BSC-DUST simulation, 14 January 2014, 12:00 UTC

Vertical structure of smoke plume Space based derived observations

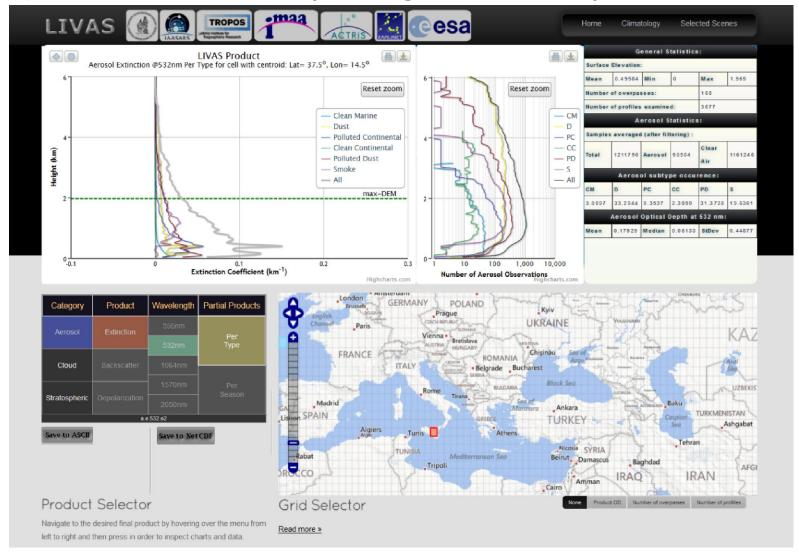








Global 3D climatology of aerosols and clouds LIVAS portal under BEYOND (1x1 degree resolution)

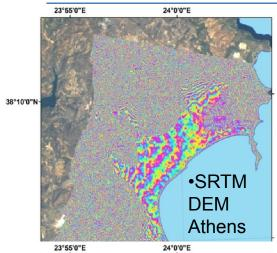


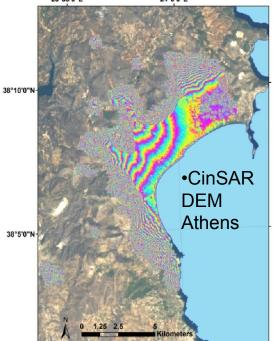
InSAR and CinSAR services

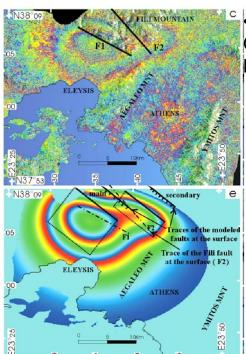
Operational Deformation Rate monitoring

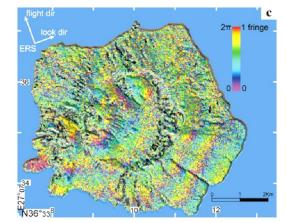
ESA AO ERS & ENVISAT awarded projects







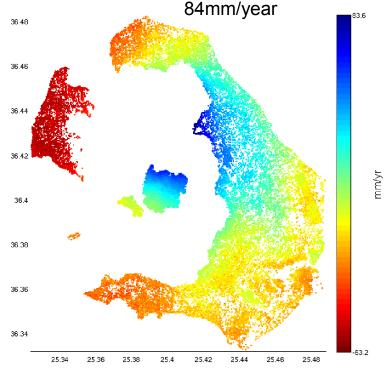




 1999 Athens earthquake Crustal Post Seismic
 Deformation 80-90mm •Santorini volcano unrest 2011-12

•~60000 points

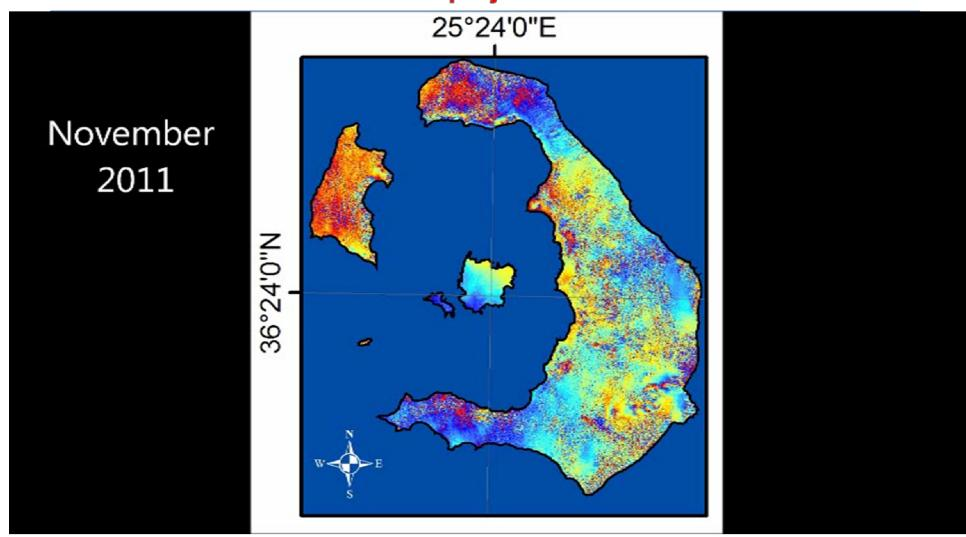
•Deformation rate - 63mm/year -



•Nisiros volcano unrest Deformation rate 1997-2000 87mm/year

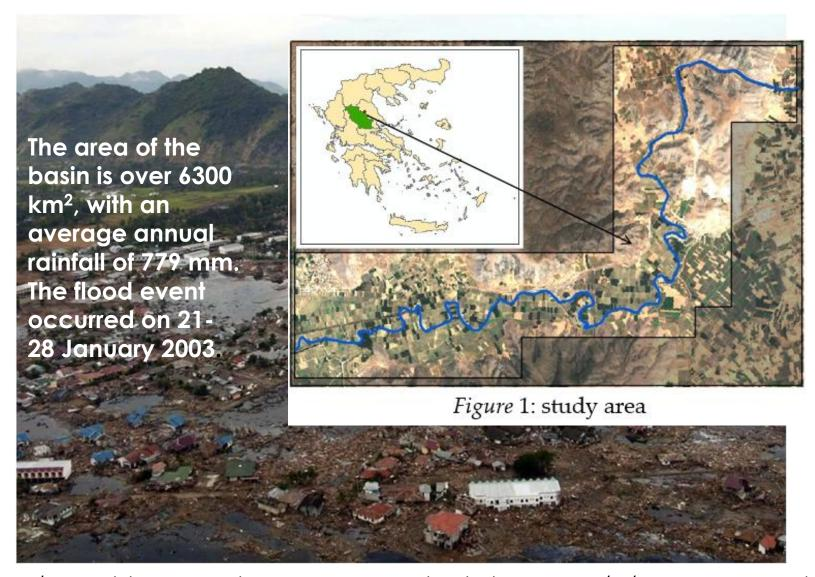
InSAR and CinSAR services Operational Deformation Rate monitoring ESA AO ERS & ENVISAT awarded projects







Flood Risk Modelling and Flood extend



SWF/GEO Workshop on Natural Disasters Mitigation and Earth Observations 13/01/2014, Geneva, Switzerland



Flood Risk Modelling and Flood extend

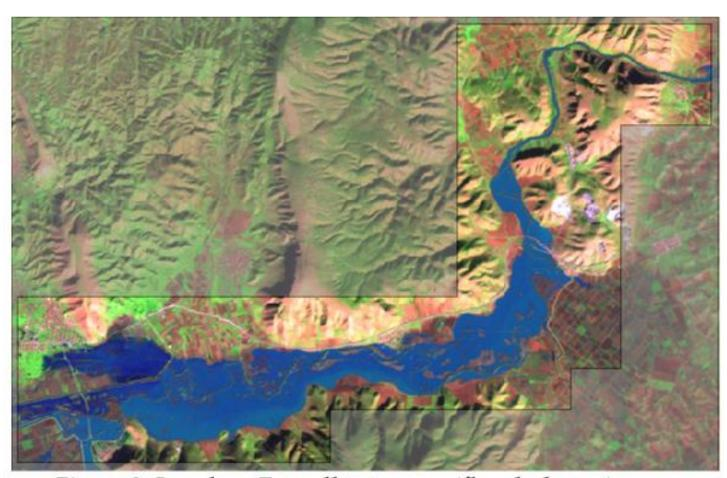


Figure 3: Landsat-7 satellite image (flooded area)



Flood Risk Modelling and Flood extend




Figure 5: LISFLOOD-FP hydraulic model



Thank you for your attention!

For more information

http://www.beyond-eocenter.eu